Agenda

- 1. FirstNet and NPSBN Update
- 2. Data Collection Requirements
- 3. Proposed Coverage Build-Out Methodology
- 4. Proposed Coverage Build-Out Phases

FirstNet Duties & the Nationwide Public Safety Broadband Network (NPSBN)

- Develop and implement a nationwide network
- Issue system construction RFP(s)
- Ensure the ongoing maintenance, operation and improvement of the network
- The NPSBN to be designed with broad input from public safety at the state, territory, county, municipal, and tribal level:
 - Input coming during the consultation process

- Provide nationwide coverage, including rural and remote areas
- Meet public safety requirements

 provide priority and preemption during emergencies
- Build in resiliency and reliability
- Evolve with technology to provide access to applications and innovative services

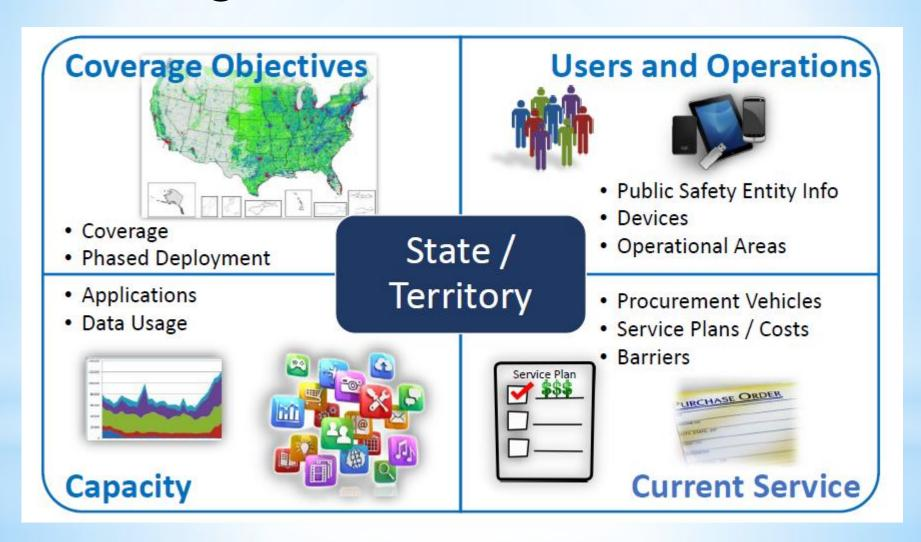






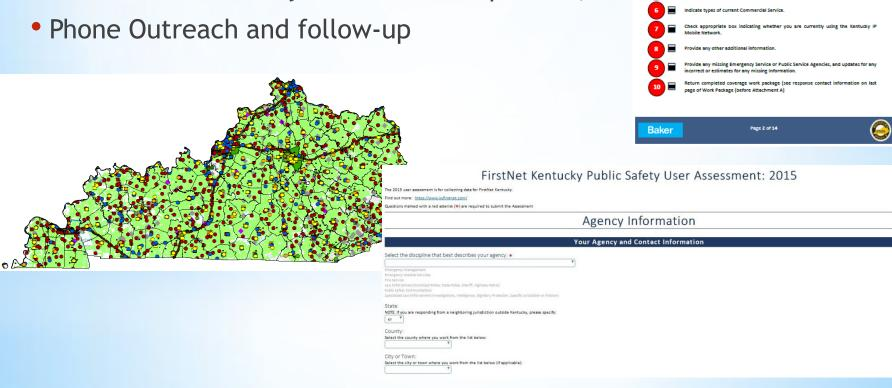


Planning Data Collection



KY FirstNet Team Planning Activities to Date

- County work packets distributed,
 - Initial OEC Coverage Suggestions,
- PSAP areas and incidents collection,
- Additional Public Safety Assessment in process,



Kentucky FirstNet Requirements Work Package McCracken County Proposed Coverage Checklist Please check each item below as completed to assure that all required feedback is provided. The below checklist numbers are also shown at each work package area where the corresponding feedback is to be provided.

Handheld, Vehicular, and Satellite/Deployable levels of coverage.

our emergency management/public safety operational needs.

. Entering feedback directly in the electronic file and return via email

Print and note feedback directly on hard copies which may be:
 scanned and returned via email

emergency management/public safety operational needs.

Provide information on any special events

Responses can be provided by:

Note the delimiting factors and map symbologies for the OEC's baseline of In-Building,

Evaluate subsequent Map Pages and identify potential coverage differences based on

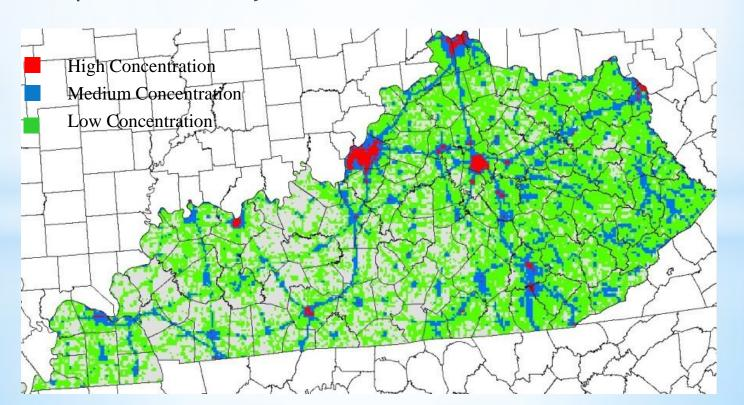
If changes are required, indicate those potential coverage differences to the baseline In-Building, Handheld, Vehicular, and/or Satelitle/Deployable coverage by marking up the Map Pages and/or explaining in the subsequent Coverage Feedback section.

Add additional Feedback and/or Map Pages as required to thoroughly describe your potential coverage differences or provide other information pertinent to your

Data to be Compiled: Coverage

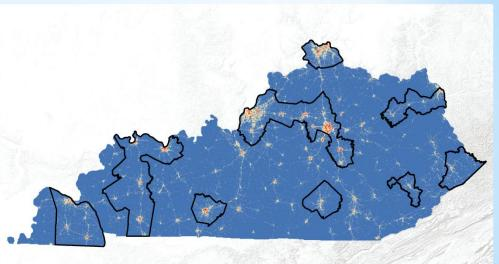
1. Co	verage	Identify desired coverage and proposed deployment phases within the State/Territory
<u>1a.</u>	Coverage Objectives	Identify State/Territory coverage by developing a baseline or providing feedback and changes to the FirstNet baseline
<u>1b.</u>	Phased Deployment Approach	Provide recommendations on targeted areas or objectives for each deployment phase (suggest a minimum of 5 phases)

Initial criteria for phased deployment is being proposed - maps to be developed for delivery to FirstNet:



Coverage Build-Out Methodology

- Work at regional level to take into account local input and measure objectives across multiple counties;
- Incorporate high level suggestions provided;
- Utilize concentration data provided by FirstNet but updated as necessary from local input;
- Also incorporate incident data where available
- Base targets on proposed milestones from FirstNet.

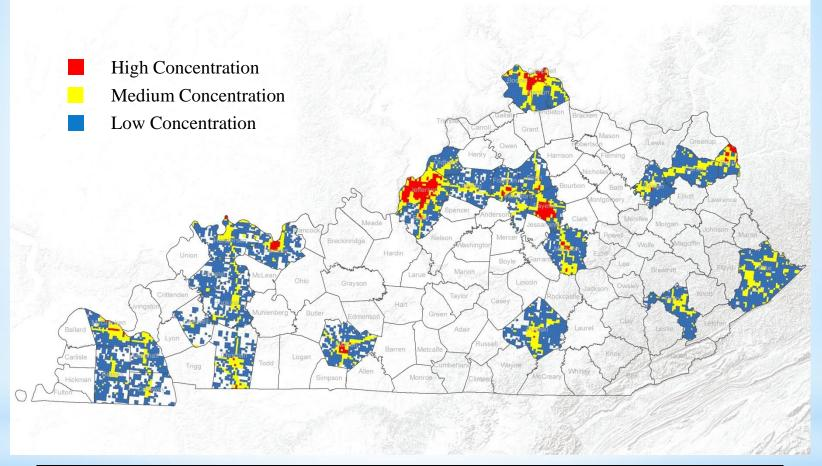




Coverage Build-Out -- Suggestions

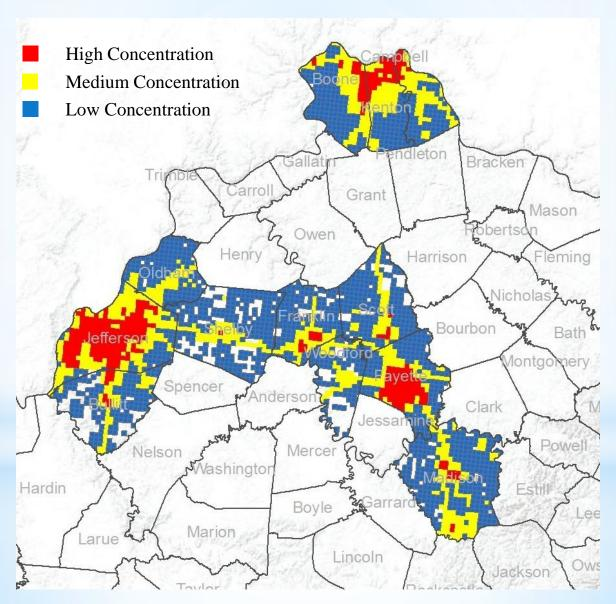
Phase	FirstNet Guidelines (% of Objectives) from Draft RFP	Recommended Criteria
1	20% of total 20% of rural	High Concentration focus in target areas plus some rural coverage (addressed by county)
2	60% of total 40% of rural	Medium Concentration focus and additional rural (addressed by county)
3	85% of total 60% of rural	Interstate and major roads to connect High/Medium areas
4	95% of total 80% of rural	Address largest remaining gap areas
5	100% of total 100% of rural	Complete build-out of coverage objectives

Proposed Phase 1 Build-Out

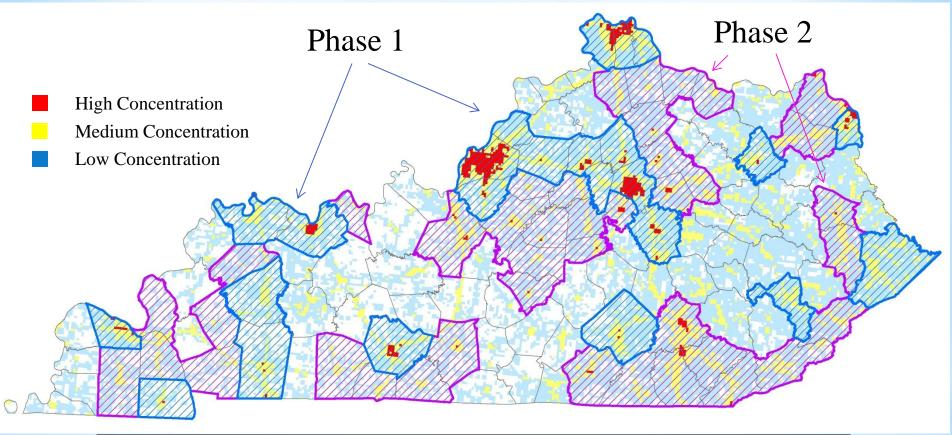


3	State Coverage Objectives Sq Mi	Phase 1 Coverage Objectives Sq Mi	Phase 1 Percentage of Coverage
Hi	511.16	444.16	86.89%
Med	5194.54	1875.97	36.11%
Lo	21672.26	4746.19	21.90%
Total	27377.96	7066.33	25.81%

Proposed Phase 1 Build-Out: Central

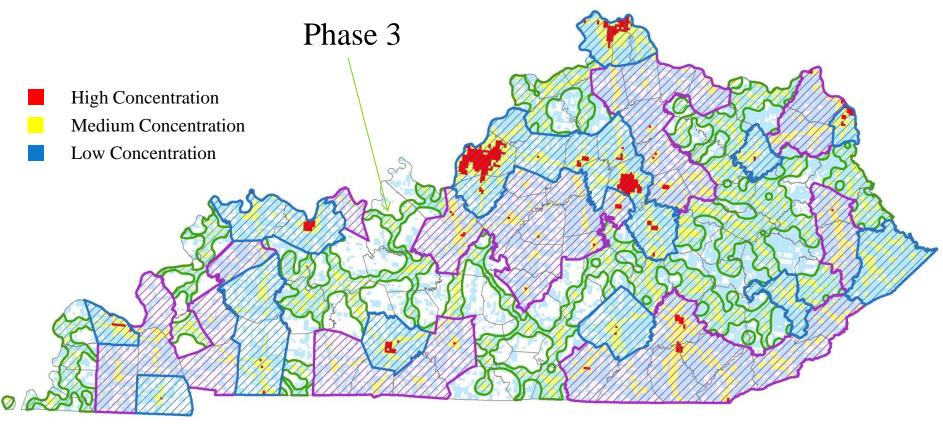


Proposed Phase 1 & 2 Build-Out



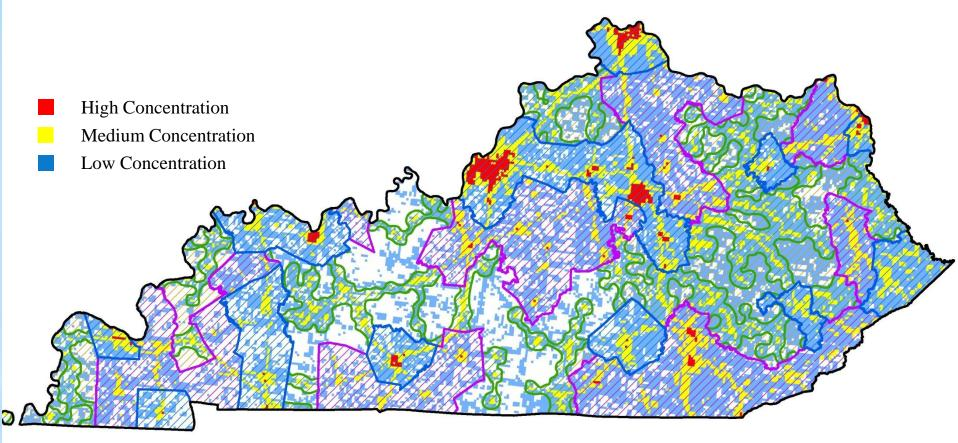
3	State Coverage Objectives Sq Mi	Phase 1 Coverage Objectives Sq Mi	Phase 1 Percentage of Coverage	Phase 2 Coverage Objectives Sq Mi	Phase 1 & 2 Coverage Objectives Sq Mi	Phase 1 & 2 Percentage of Coverage
Hi	511.16	444.16	86.89%	66.62	510.78	99.93%
Med	5194.54	1875.97	36.11%	1866.81	3742.78	72.05%
Lo	21672.26	4746.19	21.90%	7789.59	12535.79	57.84%
Total	27377.96	7066.33	25.81%	9723.02	16789.35	61.32%

Proposed Phase 1, 2 & 3 Build-Out



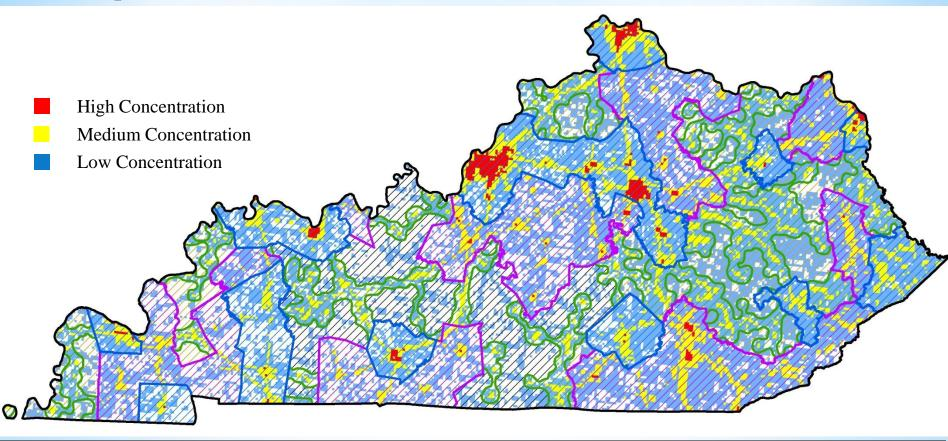
1	State Coverage Objectives Sq Mi	Phase 1 Coverage Objectives Sq Mi	Phase 1 Percentage of Coverage	Phase 2 Coverage Objectives Sq Mi	Phase 1 & 2 Coverage Objectives Sq Mi	Phase 1 & 2 Percentage of Coverage	Phase 3 Coverage Objectives Sq Mi	Phase 1, 2 & 3 Coverage Objectives Sq Mi	Phase 1, 2 & 3 Percentage of Coverage
Hi	510.78	444.16	86.96%	66.62	510.78	100.00%	0.00	510.78	100.00%
Med	5191.69	1875.97	36.13%	1866.81	3742.78	72.09%	1448.91	5191.69	100.00%
Lo	21668.15	4746.19	21.90%	7789.59	12535.79	57.85%	5191.75	17727.54	81.81%
Total	27370.62	7066.33	25.82%	9723.02	16789.35	61.34%	6640.67	23430.01	85.60%

Proposed Phase 1-4 Build-Out



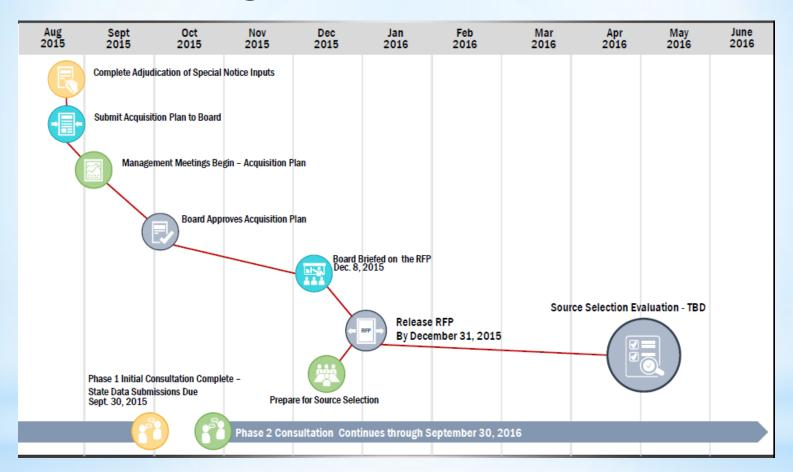
				Phase 2			Phase 3			Phase 4		
	State Coverage		Phase 1	Coverage	Phase 1 & 2	Phase 1 & 2	Coverage	Phase 1, 2 & 3	Phase 1, 2 & 3	Coverage	Phase 1, 2, 3 & 4	Phase 1, 2, 3 &
	Objectives Sq	Phase 1 Coverage	Percentage of	Objectives Sq	Coverage	Percentage of	Objectives Sq	Coverage	Percentage of	Objectives Sq	Coverage	4 Percentage of
	Mi	Objectives Sq Mi	Coverage	Mi	Objectives Sq Mi	Coverage	Mi	Objectives Sq Mi	Coverage	Mi	Objectives Sq Mi	Coverage
Hi	510.78	444.16	86.96%	66.62	510.78	100.00%	0.00	510.78	100.00%	0.00	510.78	100.00%
Med	5191.69	1875.97	36.13%	1866.81	3742.78	72.09%	1448.91	5191.69	100.00%	0.00	5191.69	100.00%
Lo	21668.15	4746.19	21.90%	7789.59	12535.79	57.85%	4981.46	17517.25	80.84%	2632.03	20149.27	92.99%
Total	27370.62	7066.33	25.82%	9723.02	16789.35	61.34%	6430.37	23219.72	84.83%	2632.03	25851.74	94.45%

Proposed Phase 1-5 Build-Out



	State Coverage Objectives Sq Mi	Phase 1 Coverage Objectives Sq Mi	Phase 1 Percentage of Coverage	Phase 2 Coverage Objectives Sq Mi	Phase 1 & 2 Coverage Objectives Sq Mi	Phase 1 & 2 Percentage of Coverage	Phase 3 Coverage Objectives Sq Mi	Phase 1, 2 & 3 Coverage Objectives Sq Mi	Phase 1, 2 & 3 Percentage of Coverage	Phase 4 Coverage Objectives Sq Mi	Phase 1, 2, 3 & 4 Coverage Objectives Sq Mi	Phase 1, 2, 3 & 4 Percentage of Coverage	Phase 5 Coverage Objectives Sq Mi	Phase 1, 2, 3, 4 & 5 Coverage Objectives Sq Mi	Phase 1, 2, 3, 4 & 5 Percentage of Coverage
Hi	510.78	444.16	86.96%	66.62	510.78	100.00%	0.00	510.78	100.00%	0.00	510.78	100.00%	0.00	510.78	100.00%
Med	5191.69	1875.97	36.13%	1866.81	3742.78	72.09%	1448.91	5191.69	100.00%	0.00	5191.69	100.00%	0.00	5191.69	100.00%
Lo	21668.15	4746.19	21.90%	7789.59	12535.79	57.85%	4981.46	17517.25	80.84%	2632.03	20149.27	92.99%	1518.81	21668.08	100.00%
Total	27370.62	7066.33	25.82%	9723.02	16789.35	61.34%	6430.37	23219.72	84.83%	2632.03	25851.74	94.45%	1518.81	27370.55	100.00%

FirstNet High Level Timeline



- RFP Release Targeted for End of 2015;
- Most of 2016 will be spent receiving RFP responses;
- FirstNet expects to provide governors with state plans in late 2016 or early 2017;
- Plans to begin making RFP deployment awards in 2017, with operations beginning in 2018;